

MAIN ROAD & BIBLE STREET, ELTHAM

CONGESTION BUSTING

FUNCTIONAL LAYOUT PLANS

SHEET SCHEDULE		
SHEET 01	LOCALITY PLAN AND GENERAL NOTES	
SHEET 02	MAIN ROAD, DIAMOND STREET AND CECIL STREET	
SHEET 03	MAIN ROAD AND LUCK STREET	
SHEET 04	MAIN ROAD AND PRYOR STREET	
SHEET 05	MAIN ROAD AND ARTHUR STREET	
SHEET 06	MAIN ROAD AND PANTHER PLACE	
SHEET 07	MAIN ROAD AND YORK STREET	
SHEET 08	BIBLE STREET AND CECIL STREET	
SHEET 09	BIBLE STREET AND LUCK STREET	
SHEET 10	BIBLE STREET AND PRYOR STREET	
SHEET 11	BIBLE STREET AND ARTHUR STREET	
SHEET 12	BIBLE STREET AND YORK STREET	
SHEET 13	BIBLE STREET AND HENRY STREET	
SHEET 14	SIGN SCHEDULE	

F6 11.03.22 BIBLE STREET DESIGN ADDED AND MINOR AMENDMENTS TO MAIN ROAD

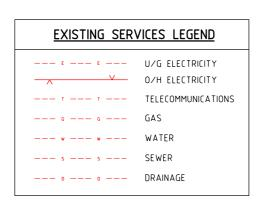
F5 18.02.22 BIBLE STREET DESIGN REMOVED

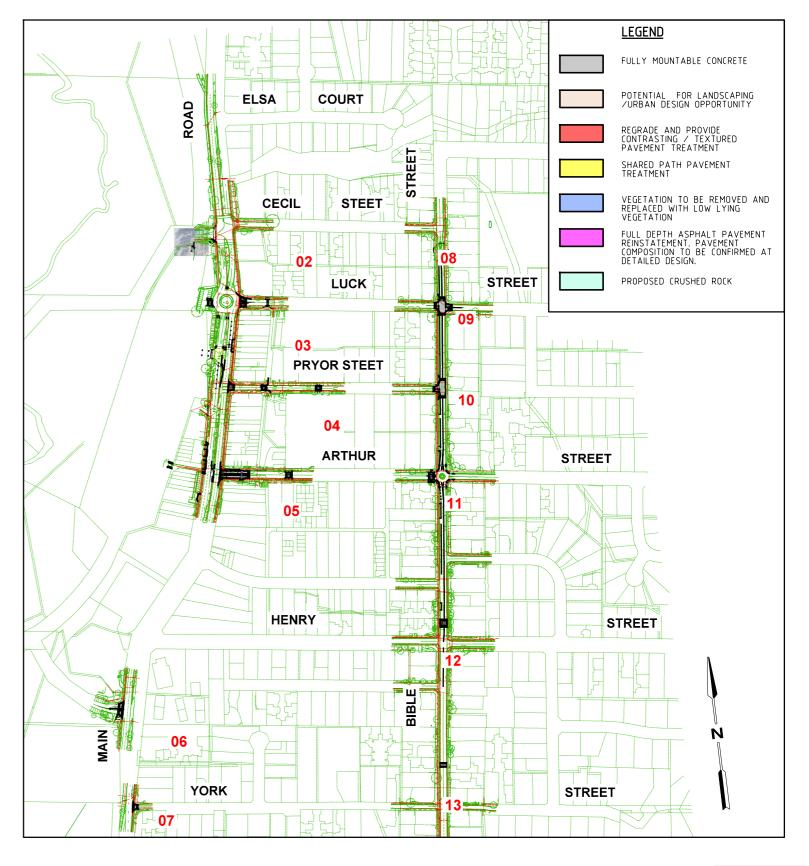
P4 27.01.21 UPDATES FOLLOWING RSA COMMENTS

F4 14.10.21 SIGN SCHEDULE SHEET ADDED F3 14.09.21 COUNCIL'S COMMENTS F2 29.04.21 MINOR AMENDMENTS

P3 23.11.20 COUNCIL AND DOT COMMENTS
P2 07.10.20 SHEETS ADDED

F1 02.02.21 MINOR AMENDMENTS







WARNING
BEWARE OF UNDERGROUND SERVICES
THE LOCATIONS OF UNDERGROUND SERVICES ARE
APPROXIMATE ONLY AND THERE EXACT POSITION
SHOULD BE PROVEN ON SITE. NO GUARANTEE IS

A.W.	K.W.	K.W.
S.K.	H.S.	K.W.
H.S.	K.W.	K.W.
H.S.	K,W.	K.W.
H.S.	K.W.	K.W.

GENERAL NOT

ALL DIMENSIONS AND RADII ARE IN METRES AND ARE TO THE FACE OF KERB AND CHANNEL

. BASE INFORMATION OBTAINED FROM FEATURE AND LEVEL SURVEY FROM SURFCOAST SURVEY & DRAFTING SERVICES P/L DATED 21 AUGUST 2020. GTA CONSULTANTS DOES NOT TAKE ANY RESPONSIBILITY FOR THE ACCURACY OF THE EXISTING CONDITIONS BASE (AERIAL PHOTOGRAPHY) ON WHICH THE SETOUT DETAIL IS BASED. PRIOR TO COMMENCEMENT OF CONSTRUCTION. THE EXISTING CONDITIONS INCLUDING UNDERGROUND SERVICES SHOULD BE VERIFIED ON SITE.

. DECLARED MAIN ROAD - MAIN ROAD - SPEED ZONE 60KM/H

DESIGNED	DESIGN CHECK	Γ
H. STEVENSON	K. WILLIAMS	
DRAWN	DRAFTING CHECK	
H. STEVENSON	K. WILLIAMS	
APPROVED BY	DATE APPROVED FOR INITIAL ISSUE	
K. WILLIAMS	18 SEPTEMBER 2020	
SCALE Hor. 0 250 500 A3	CAD FILE NO. 1:5000 V191990-01-00-F7.dgn	



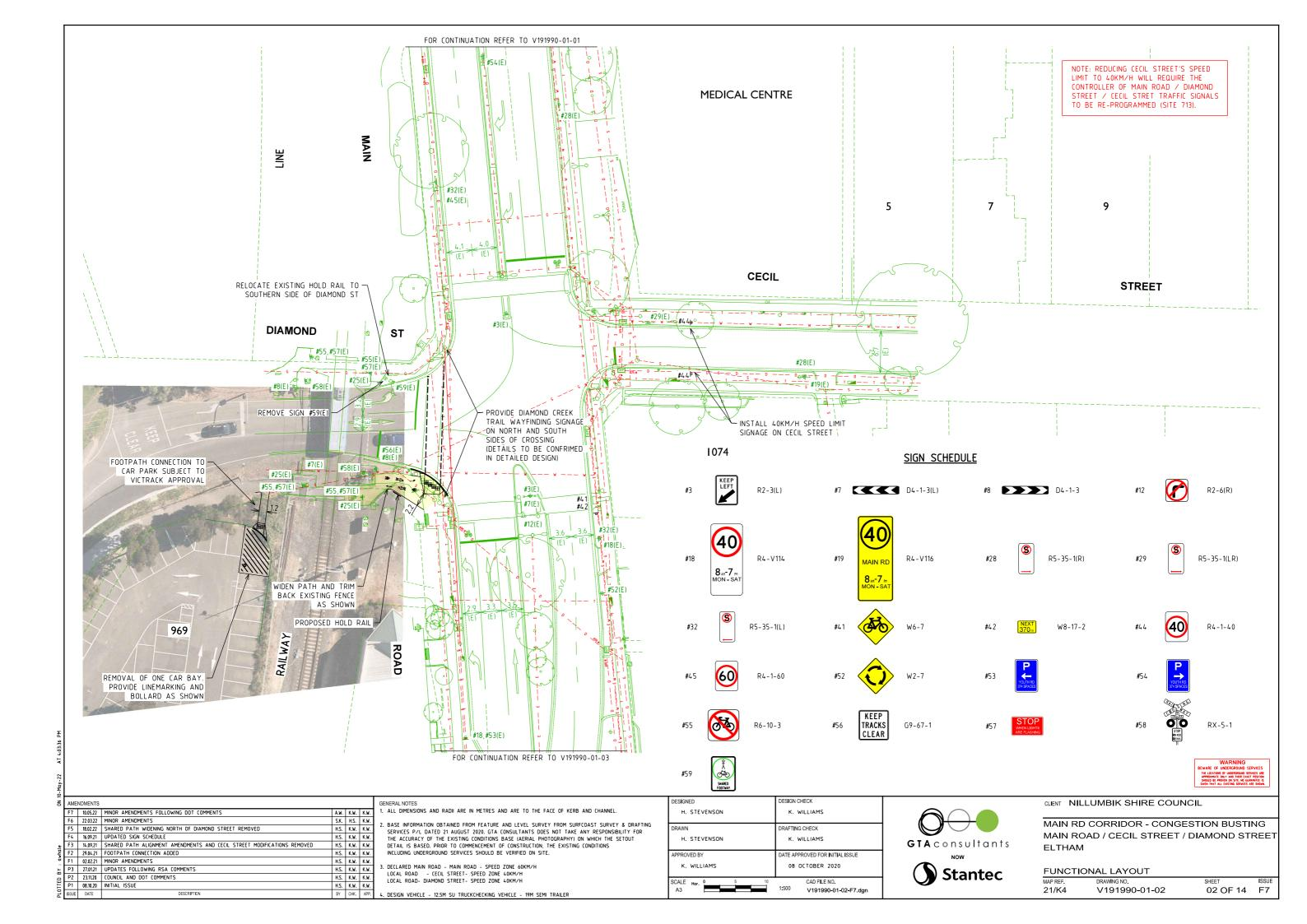
MAIN RD CORRIDOR - CONGESTION BUSTING
MAIN ROAD AND BIBLE STREET

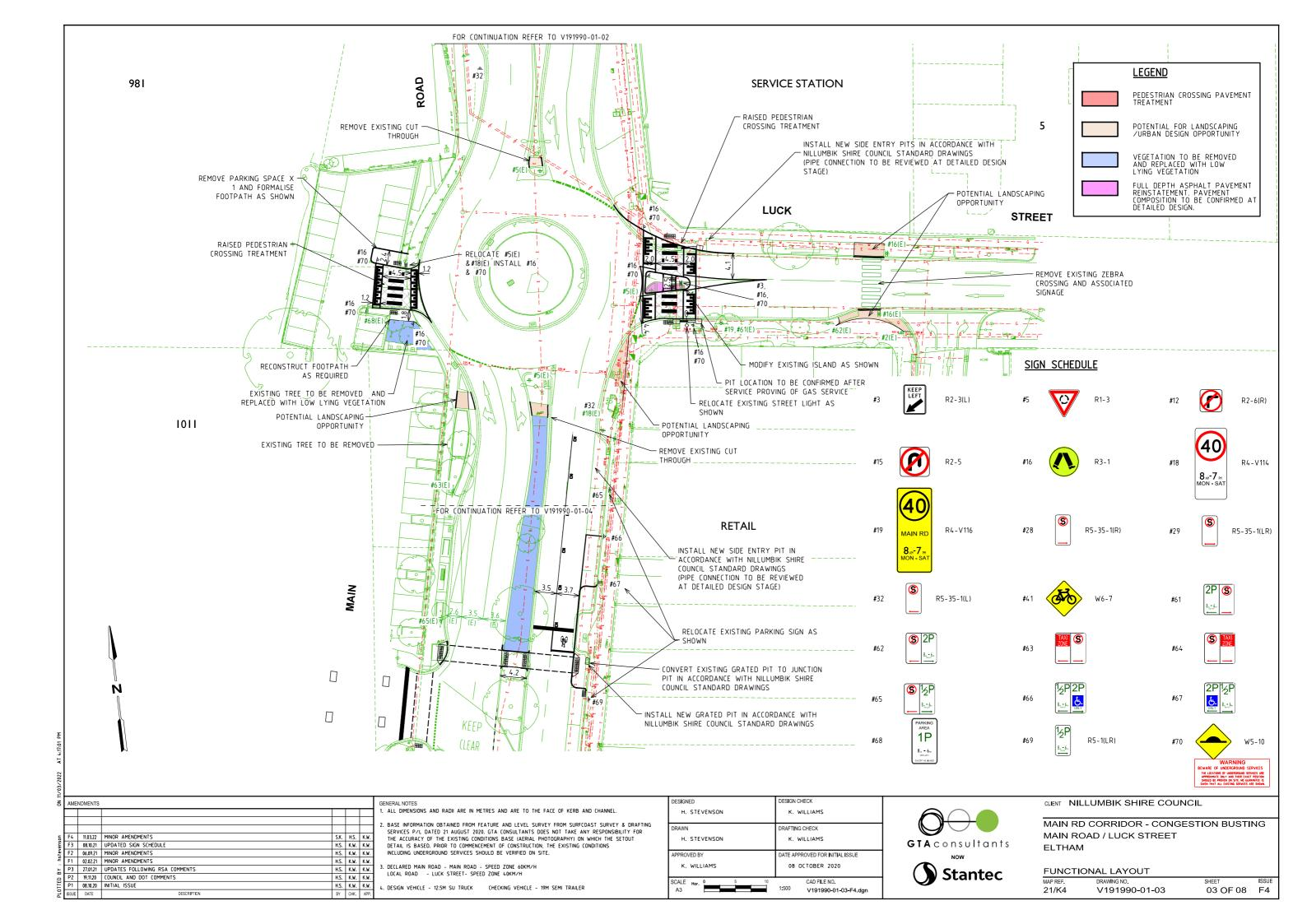
CLIENT NILLUMBIK SHIRE COUNCIL

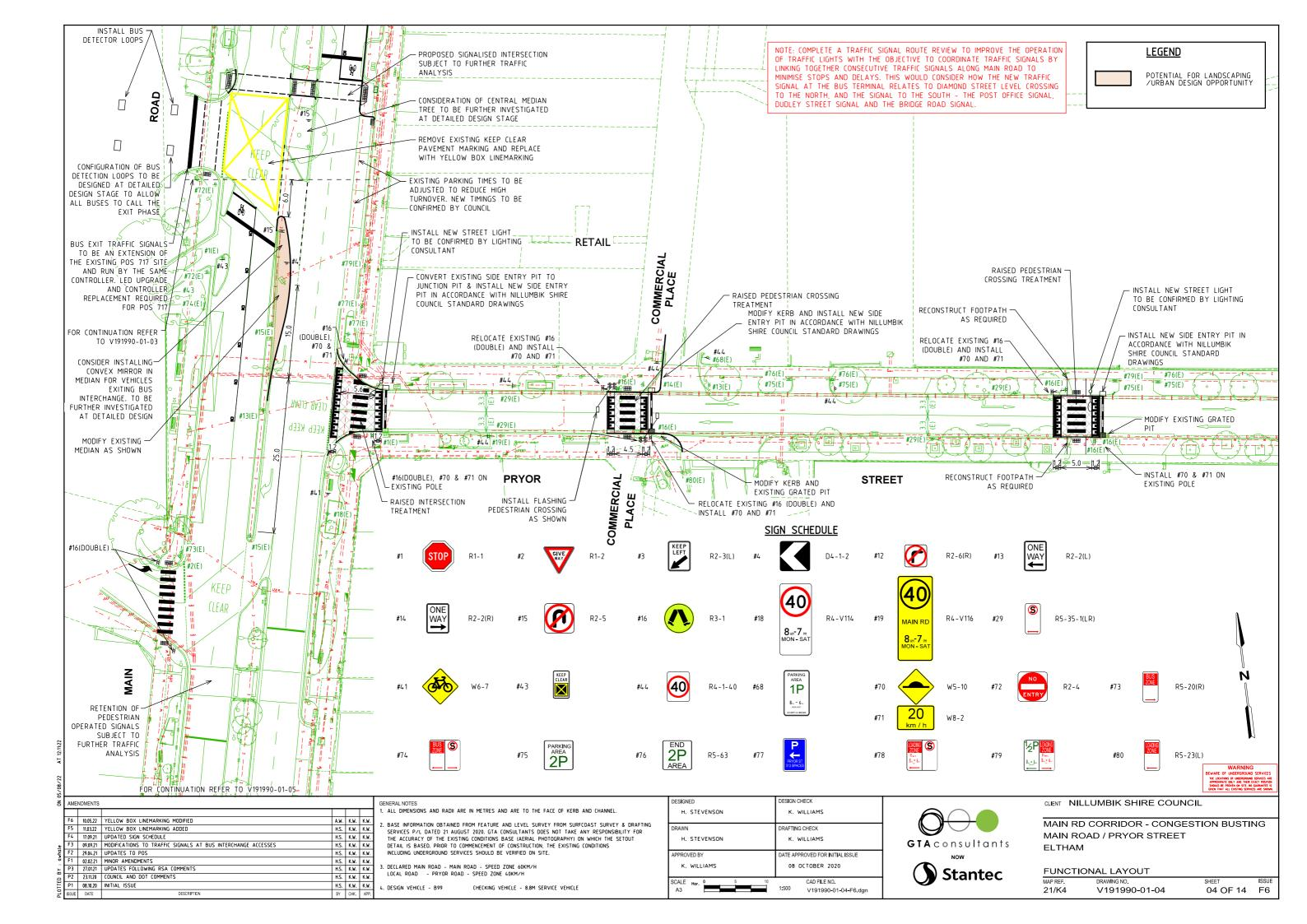
Stantec FRONT COVER MAP BEF DRAMNIN

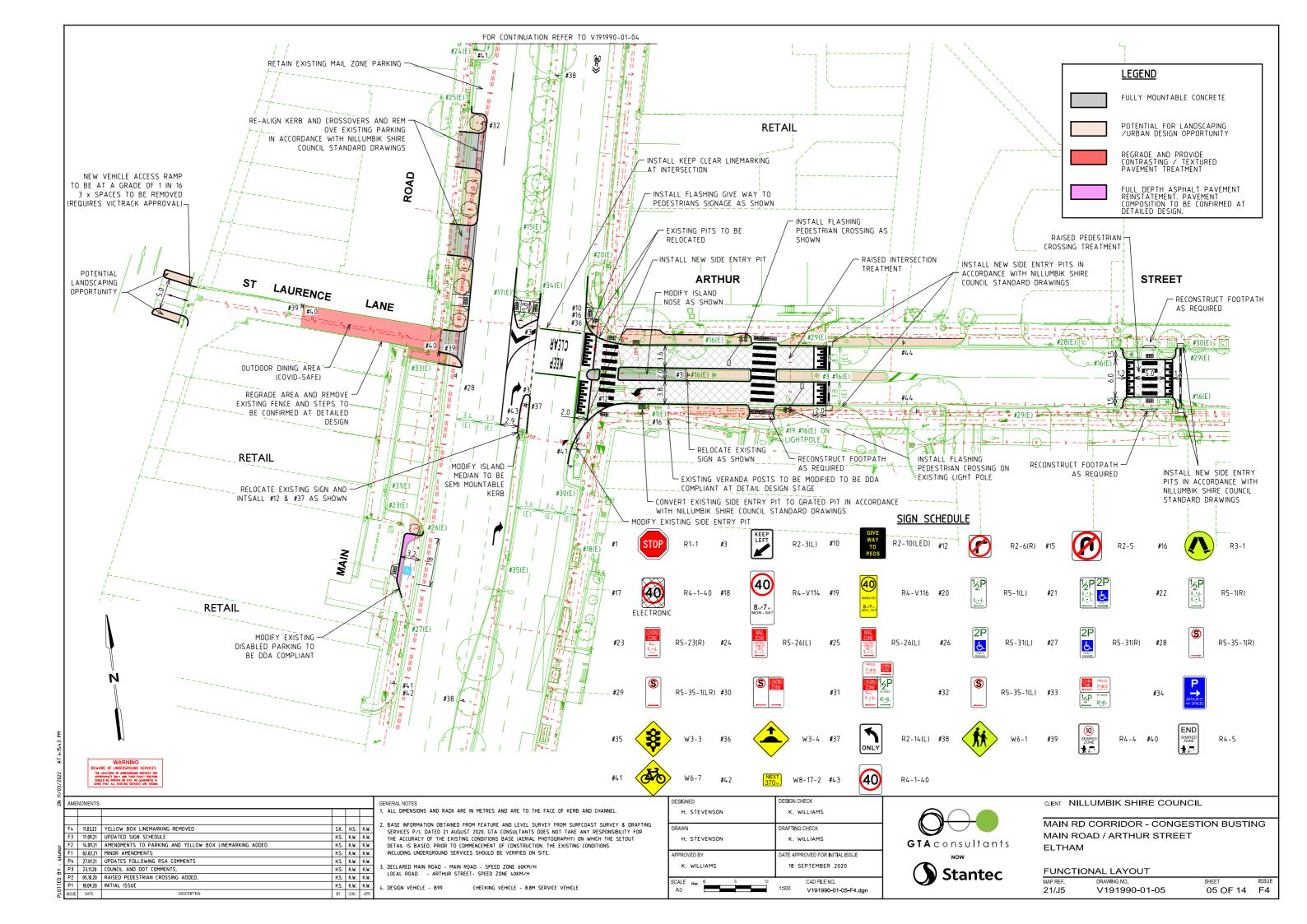
ELTHAM		

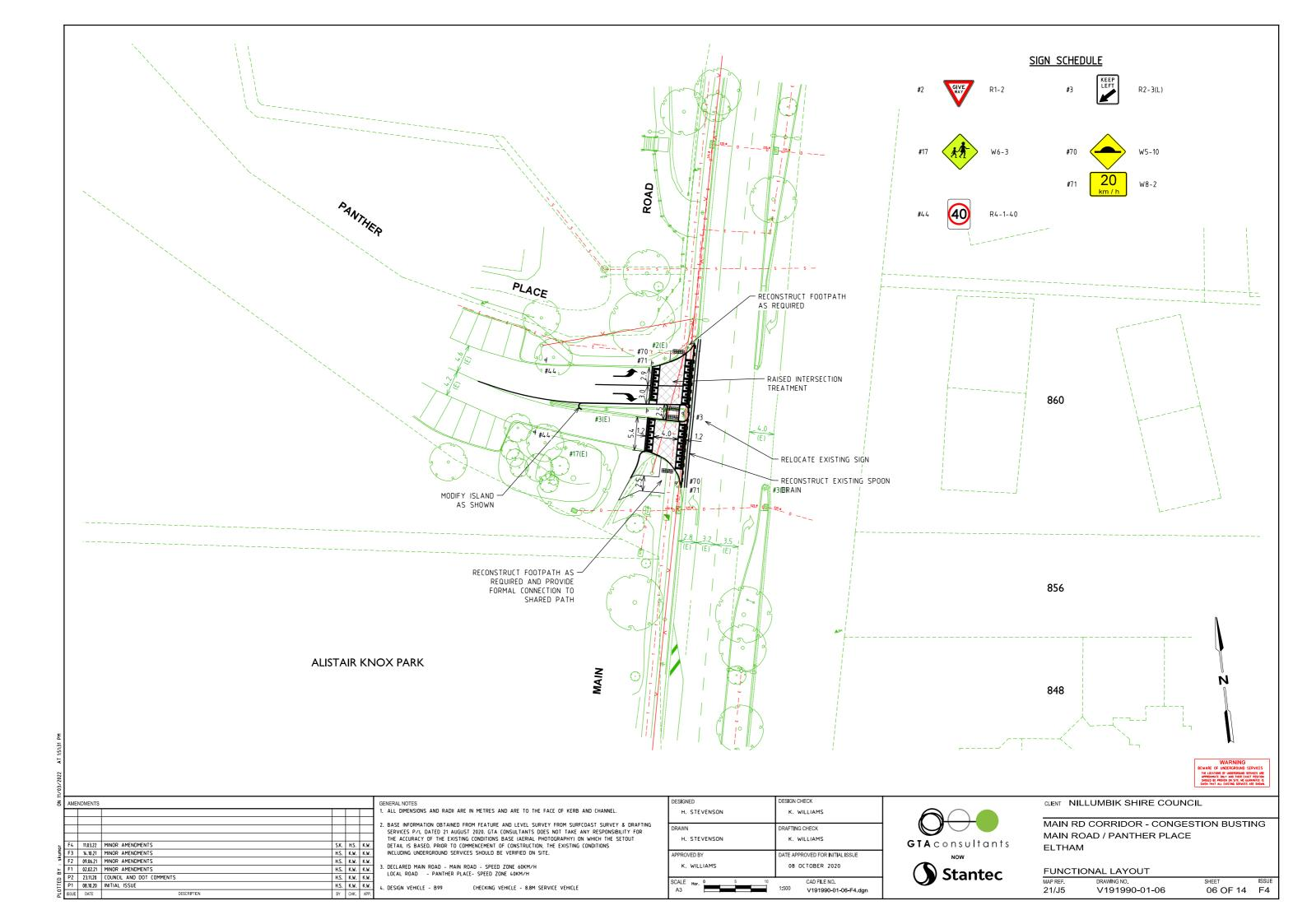
THOM: GOVERN			
MAP REF.	DRAWING NO.	ISSUE	
21/J5	V191990-01-00	F7	

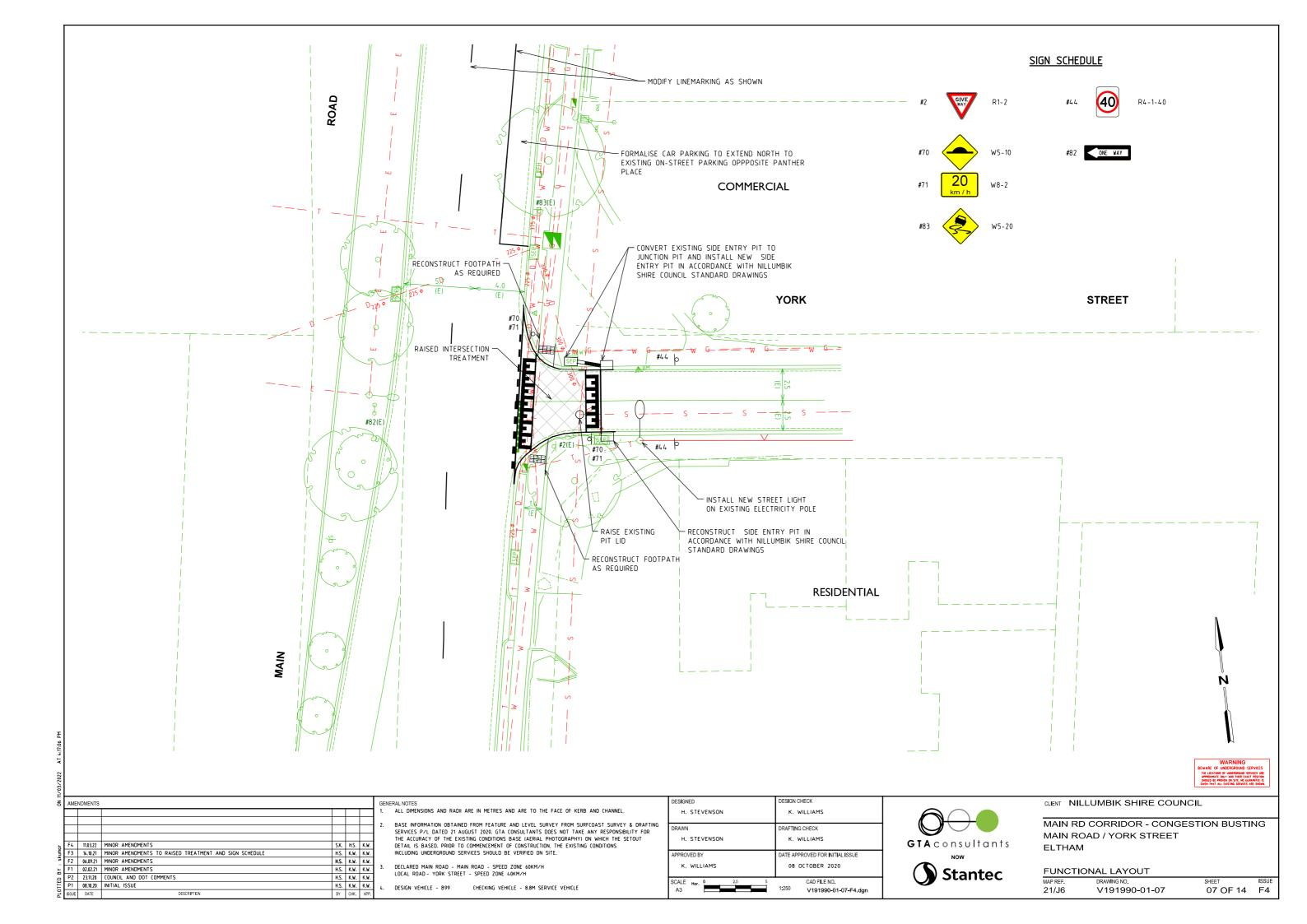


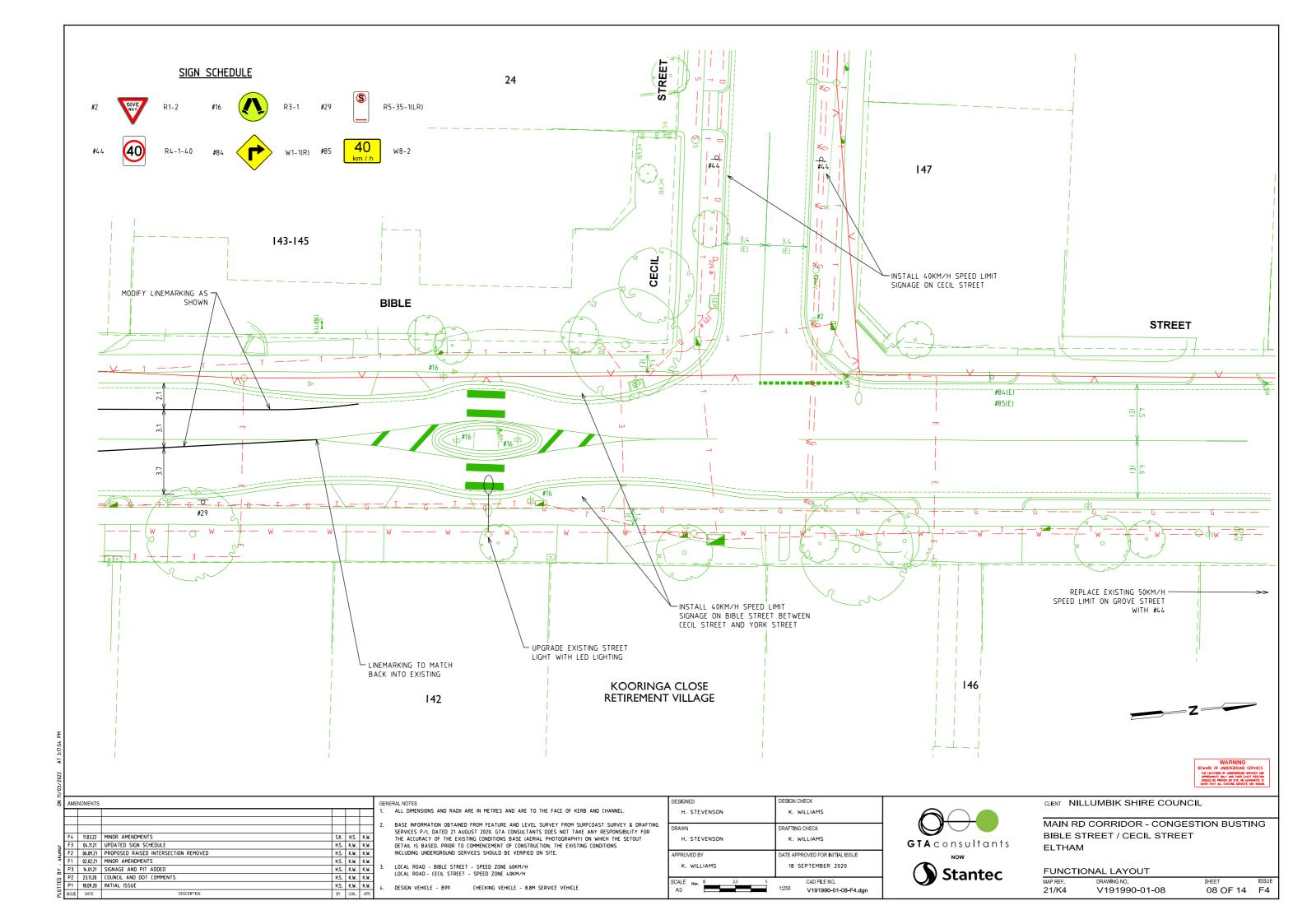


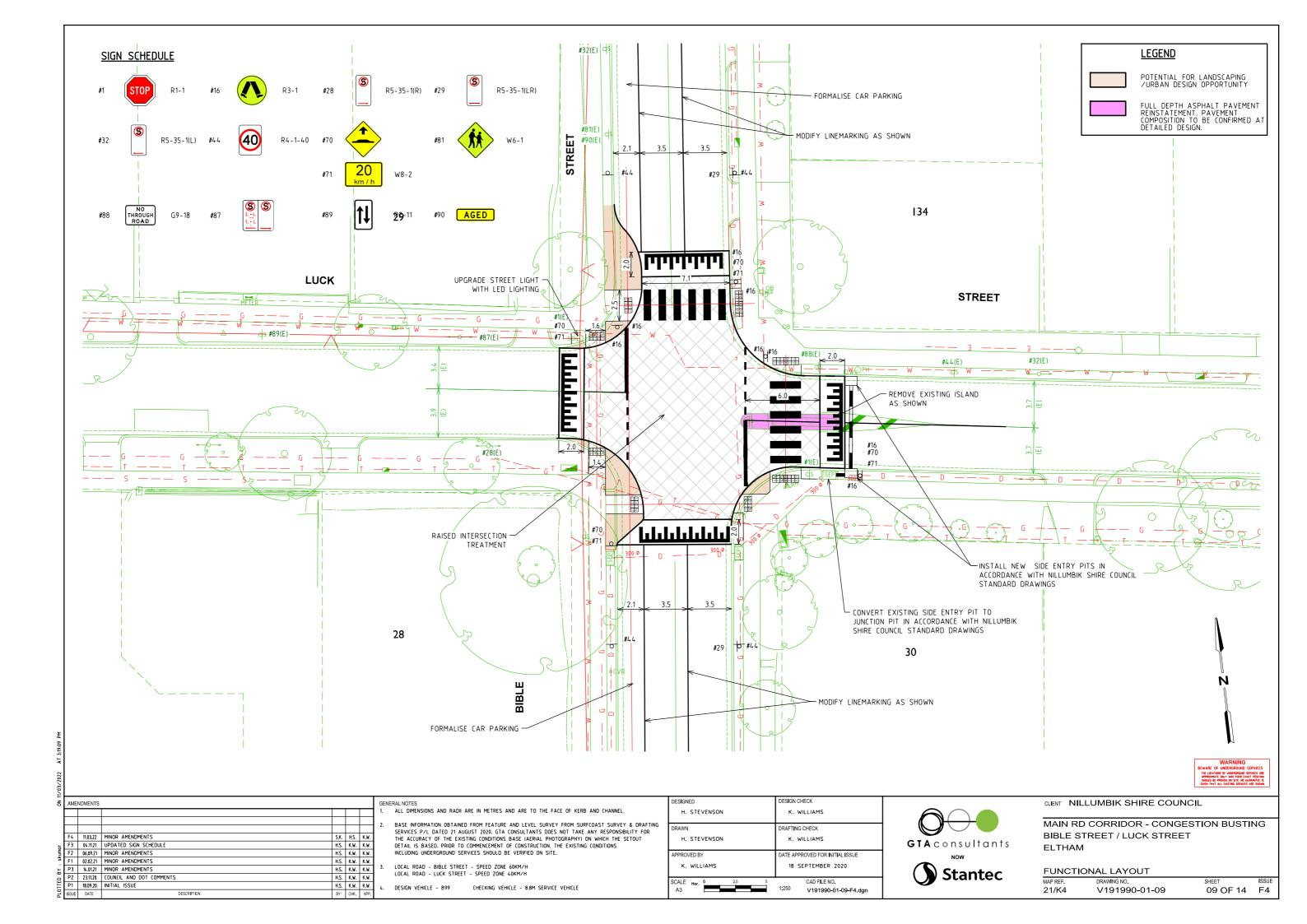


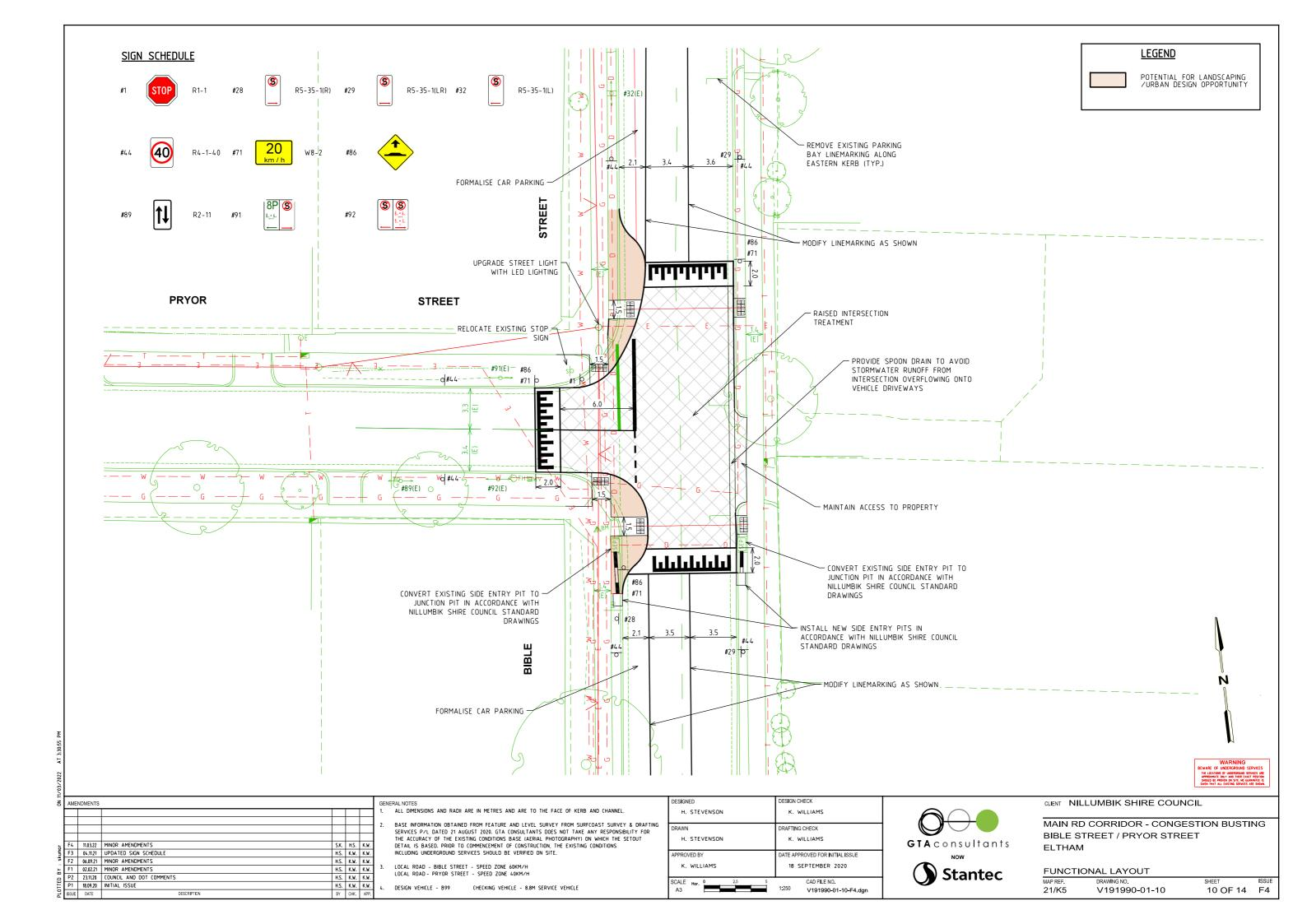


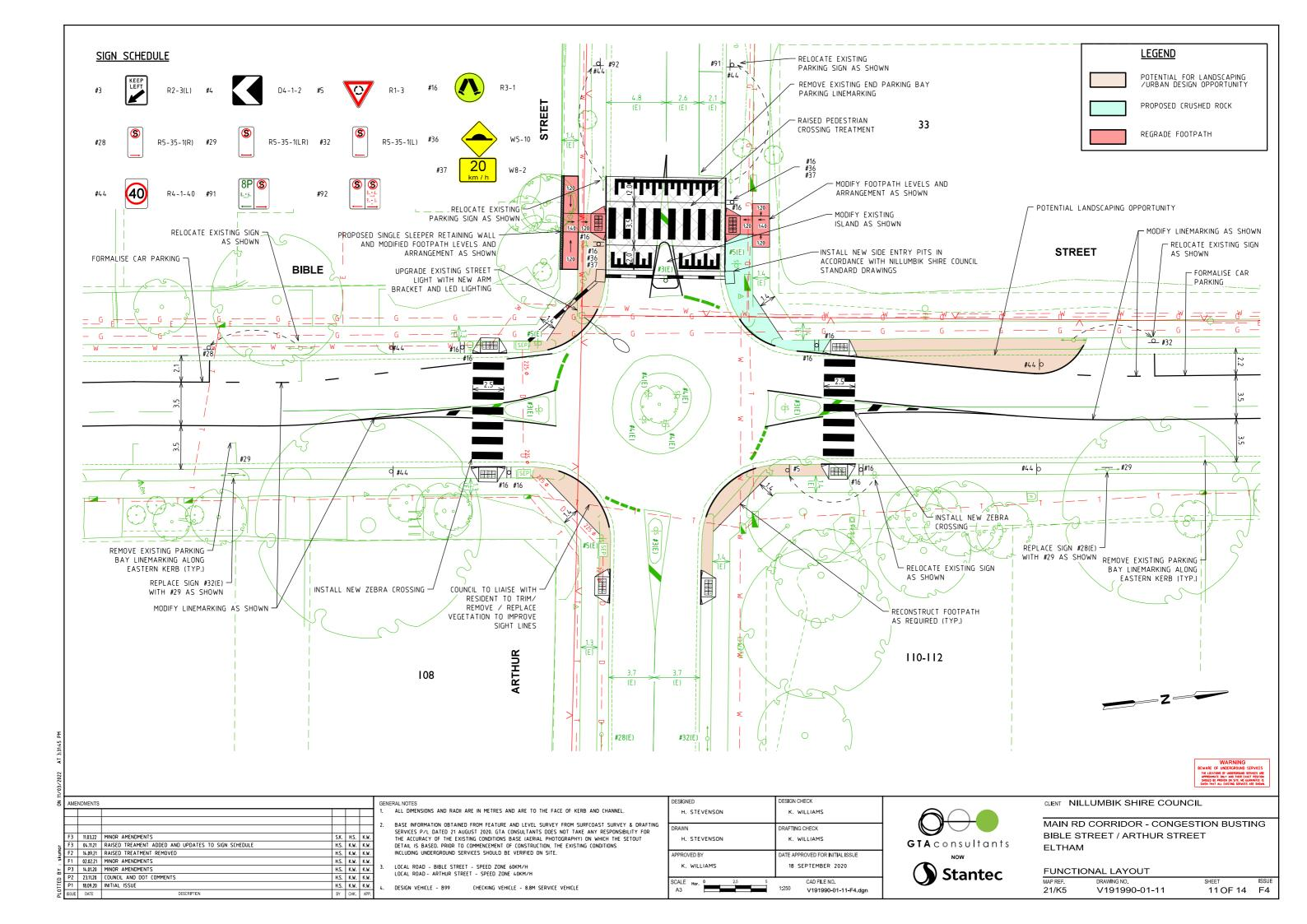


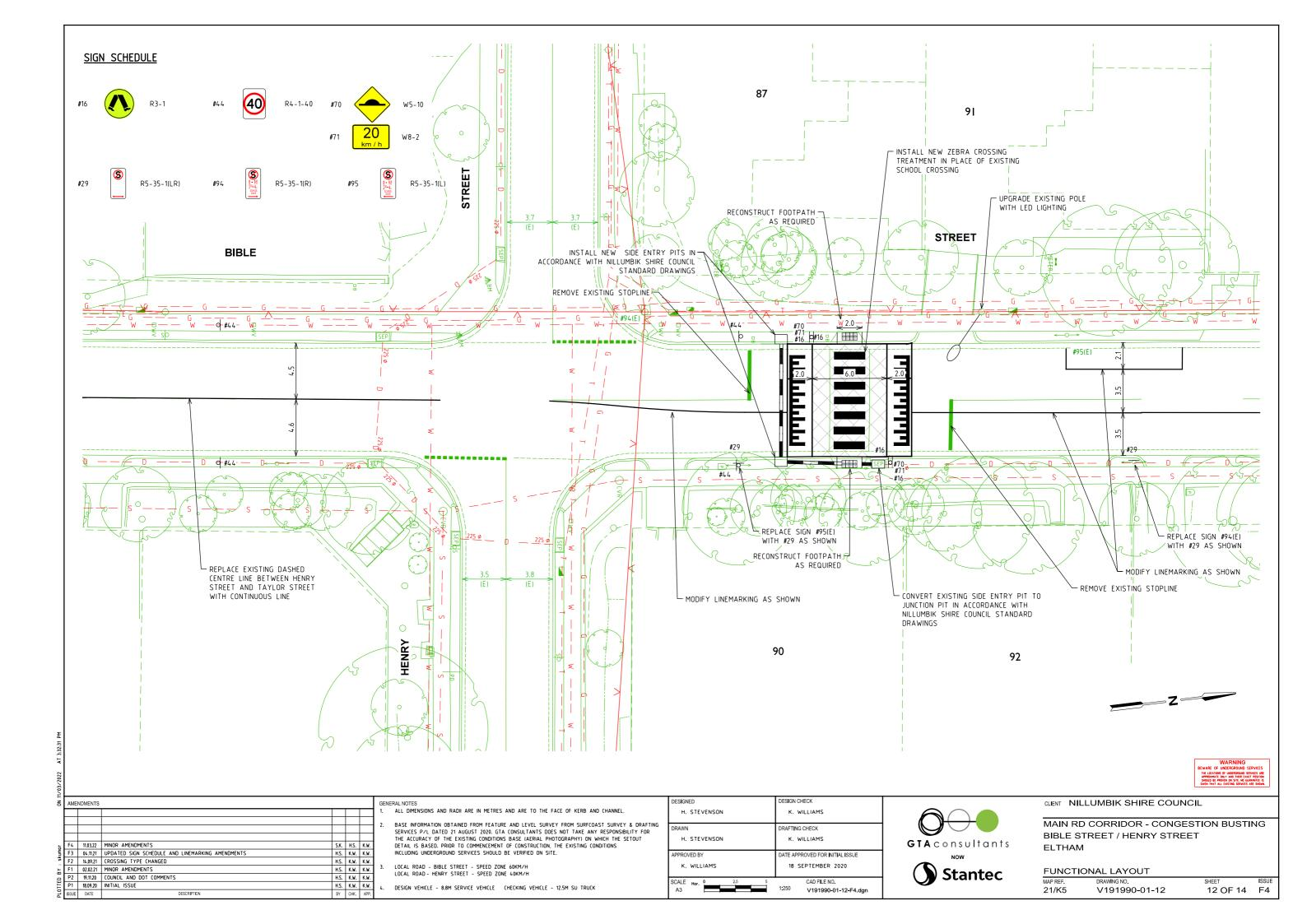


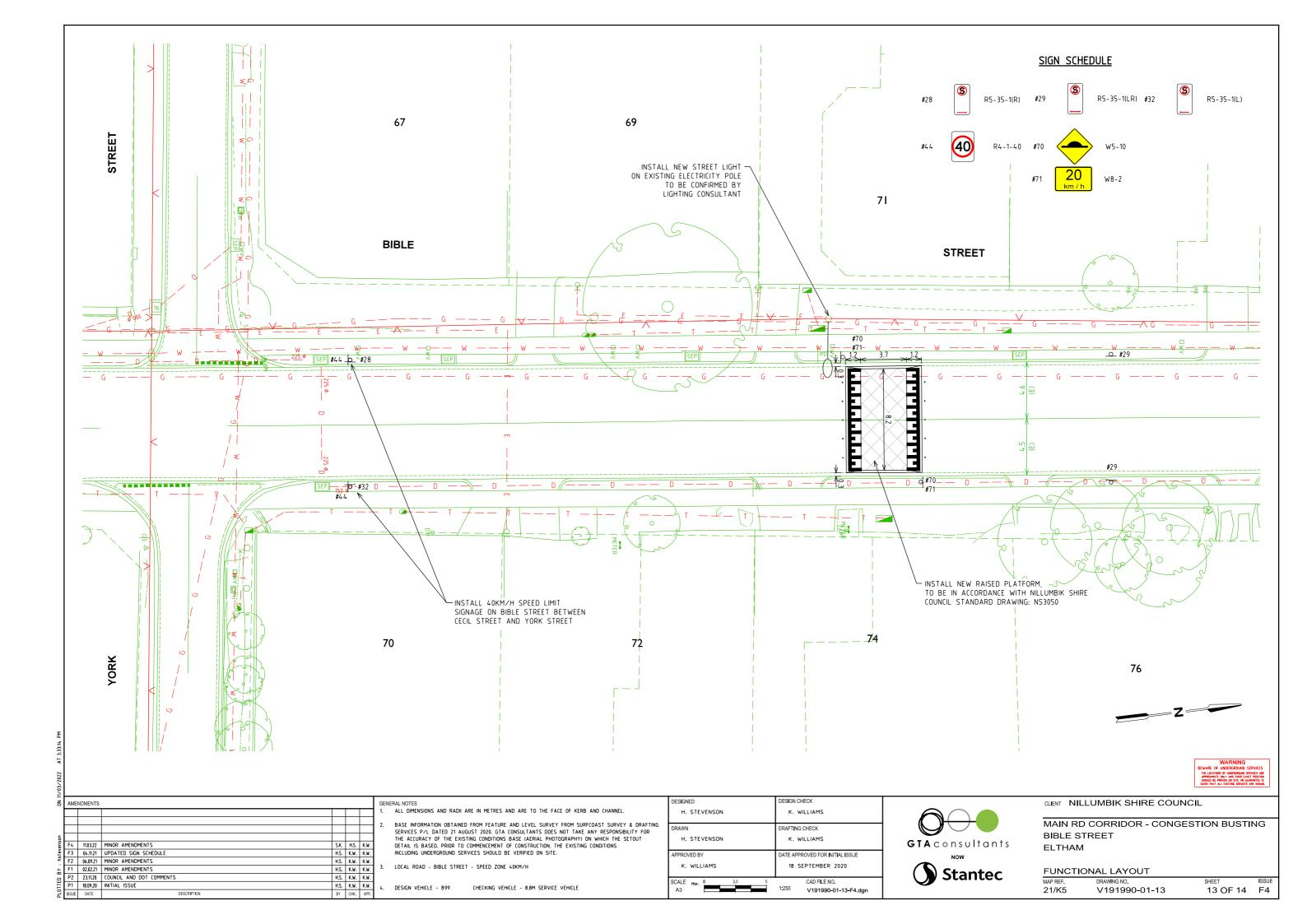













SIGN SCHEDULE



WARNING
BEWARE OF UNDERGROUND SERVICES
THE LOCATIONS OF UNDERGROUND SERVICES ARE APPROXIMATE ONLY AND THEIR EXACT POSITION
SHOULD BE PROVIDED OF SIZE. NO GLARANTEE OF

